REDCAR AND CLEVELAND BOROUGH COUNCIL (REDCAR) (WAITING AND LOADING AND PARKING PLACES) (CONSOLIDATION) (AMENDMENT) ORDER (NO. 1) 2007

The Council of the Borough of Redcar and Cleveland (hereinafter referred to as "the Council") under Sections 1, 2, 4, 32, 35, 45, 46, 47, 53 and Part IV of Schedule 9 of the Road Traffic Regulation Act 1984 (hereinafter referred to as the "Act of 1984") and of all other enabling powers and after consultation with the Chief Officer of Police in accordance with part III of Schedule 9 of the Act of 1984 hereby makes the following Order:-

- 1. This Order shall come into operation on the 25th day of June 2007 and may be cited as the Redcar and Cleveland (Consolidation) (Amendment) (Order No. 1) 2007.
- 2. The Redcar and Cleveland Borough Council (Redcar) (Waiting and Loading and Parking Places) (Consolidation) Order 2003 ("the Order") is hereby amended as follows:
 - a) Delete from Schedule No. 1.00 No Waiting at Any Time

Peirson Street

The south side from its junction with Clifford Street for a distance of 16 metres in an easterly direction.

b) Insert to Schedule No. 1.00 – No Waiting at Any Time

Corporation Road

The north side from its junction with Sandringham Road for a distance of 10 metres in a westerly direction.

South side from a point 115 metres west of its junction with West Dyke Road, for a distance of 167 metres in a westerly direction.

Peirson Street

The south side from its junction with Elliot Street for a distance of 24 metres in an easterly direction.

Sandringham Road

The west side from its junction with Corporation Road for a distance of 16 metres in a northerly direction.

Warwick Road

North-side, from its-junction with Bamburgh-Close, for a distance of 33 metres in an easterly direction.

- c. Insert Schedule No. 2.12 No Waiting Monday to Friday 8:30 9:30 a.m. and 2:45 p.m. 3:45 p.m.
- d. Insert the following to Schedule No. 2.12 No Waiting Monday to Friday 8:30 a.m. 9:30 a.m. and 2:45 p.m. 3:45 p.m.

Keswick Road

The east side from a point 10 metres south of its junction with Ambleside Avenue to a point 13 metres north of its junction with Penrith Close

The west side from a point 10 metres north of its junction with Penrith Close to a point 10 metres south of its junction with Ambleside Avenue.

Mersey Road

East side from a point 60 metres south of its junction with Corporation Road, for a distance of 284 metres in a southerly direction.

West side from a point 60 metres south of its junction with Corporation Road to its junction with St Joseph's Court.

West side from its junction with St Joseph's Court to its junction with Thames Road.

St Joseph's Court

Both sides from its junction with Mersey Road for its full length.

Thames Road

North side from its junction with Mersey Road, for a distance of 10 metres in a westerly direction.

- e. Insert Schedule No. 2.30 No Waiting Monday to Friday 8:00 a.m. 9:30 a.m. and 2:30 p.m. 4:00 p.m.
- f. Insert the following to Schedule No. 2.30 No Waiting Monday to Friday 8:00 a.m. 9:30 a.m. and 2:30 p.m. 4:00 p.m.

Hayling Grove

Both sides from its junction with Hunsdale Crescent its full length.

g. Delete the following from Schedule No. 2.9 – No Waiting Saturday and Sunday 9:00 a.m. – 3:00 p.m.

West Dyke Road

East side from a point 100 metres south of its junction with Thrush Road for a distance of 42 metres in a southerly direction.

Coniston Avenue

East side from its junction with Lakes Avenue for a distance of 38 metres in a southerly direction.

Rydal Avenue

East side from its junction with Lakes Avenue for a distance of 27 metres in a northerly direction.

Brooksbank Avenue

Both sides from its junction with West Dyke Road for a distance of 10 metres in a westerly direction.

Westfield Avenue

South side from its junction with West Dyke Road for a distance of 15.5 metres in a westerly direction.

h. By inserting the following to Schedule No. 3.11 – No Loading and Unloading Monday to Friday 8:30 a.m. – 9:30 a.m. and 2:45 p.m. – 3:45 p.m.

Keswick Road

The east side from a point 10 metres south of its junction with Ambleside Avenue to a point 13 metres north of its junction with Penrith Close.

The west side from a point 10 metres north of its junction with Penrith Close to a point 10 metres south of its junction with Ambleside Avenue.

Mersey Road

East side from a point 60 metres south of its junction with Corporation Road for a distance of 284 metres in a southerly direction.

West side from a point 60 metres south of its junction with Corporation Road to its junction with St Joseph's Court.

West side from its junction with St Joseph's Court to its junction with Thames Road.

St Joseph's Court

Both sides from its junction with Mersey Road for its full length.

Thames Road

North-side from its junction-with-Mersey-Road for a distance of 10 metres in a westerly direction.

i. By deleting from Schedule 3.80 – No Loading and Unloading Saturday and Sunday 9:00 a.m. – 3:00 p.m.

South side from its junction with West Dyke Road to its junction with Coniston Avenue.

Coniston Avenue

East side from its junction with Lakes Avenue for a distance of 38 metres in a southerly direction.

Rydal Avenue

East side from its junction with Lakes Avenue for a distance of 27 metres in a northerly direction.

Brooksbank Avenue

Both sides from its junction with West Dyke Road for a distance of 10 metres in a westerly direction.

Orchard Road

North side from its junction with West Dyke Road for a distance of 15 metres in a westerly direction.

Westfield Avenue

South side from its junction with West Dyke Road for a distance of 15.5 metres in a westerly direction.

j. By deleting the following from Schedule No. 7.20 – Limited Waiting 8:00 a.m. – 6:00 p.m. 1 Hour, no return within 2 Hours.

Scott Street

East side from a point 8 metres north of its junction with Thrush Road for a distance of 9 metres in a northerly direction.

k. By inserting the following into Schedule No. 7.20 – Limited Waiting 8:00 a.m. – 6:00 p.m. 1 Hour, no return within 2 Hours.

Scott Street

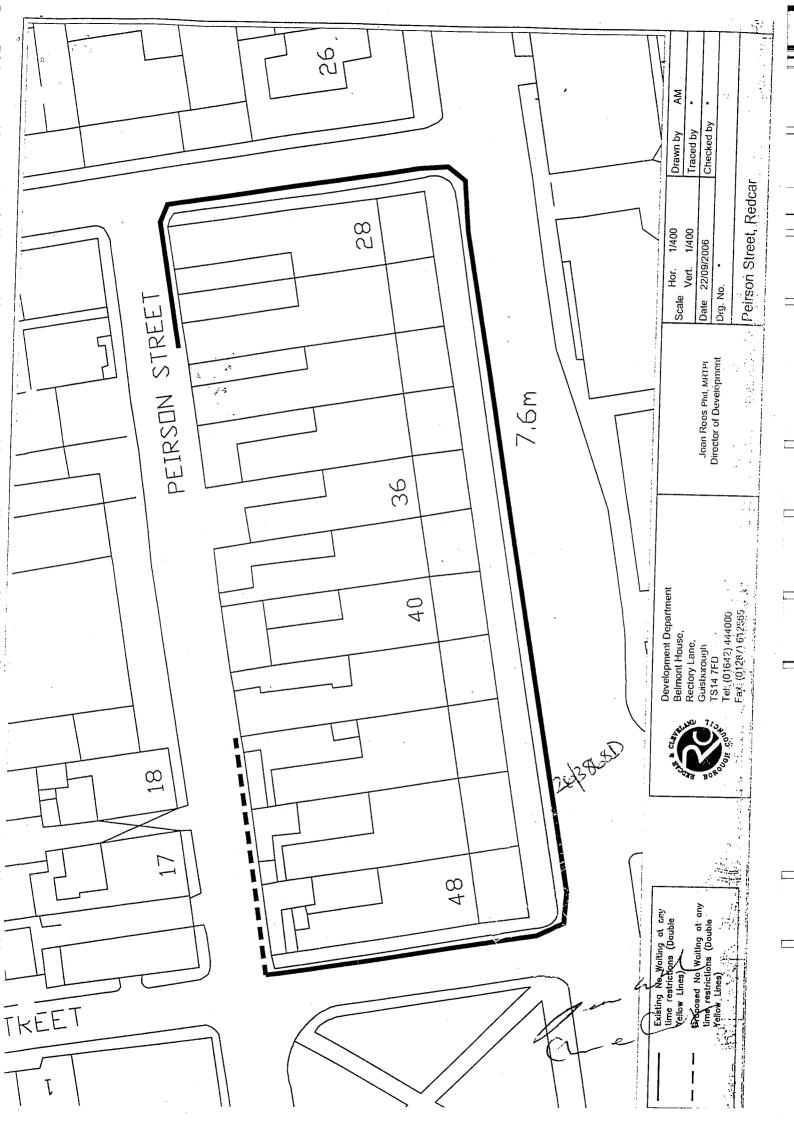
East side from a point 8 metres north of its junction with Thrush Road for a distance of 7 metres in a northerly direction.

I. By deleting the following from Schedule 7.50 – Limited Waiting Monday to Saturday 8:00 a.m. – 6:00 p.m. 2 Hours no return within 2 Hours.

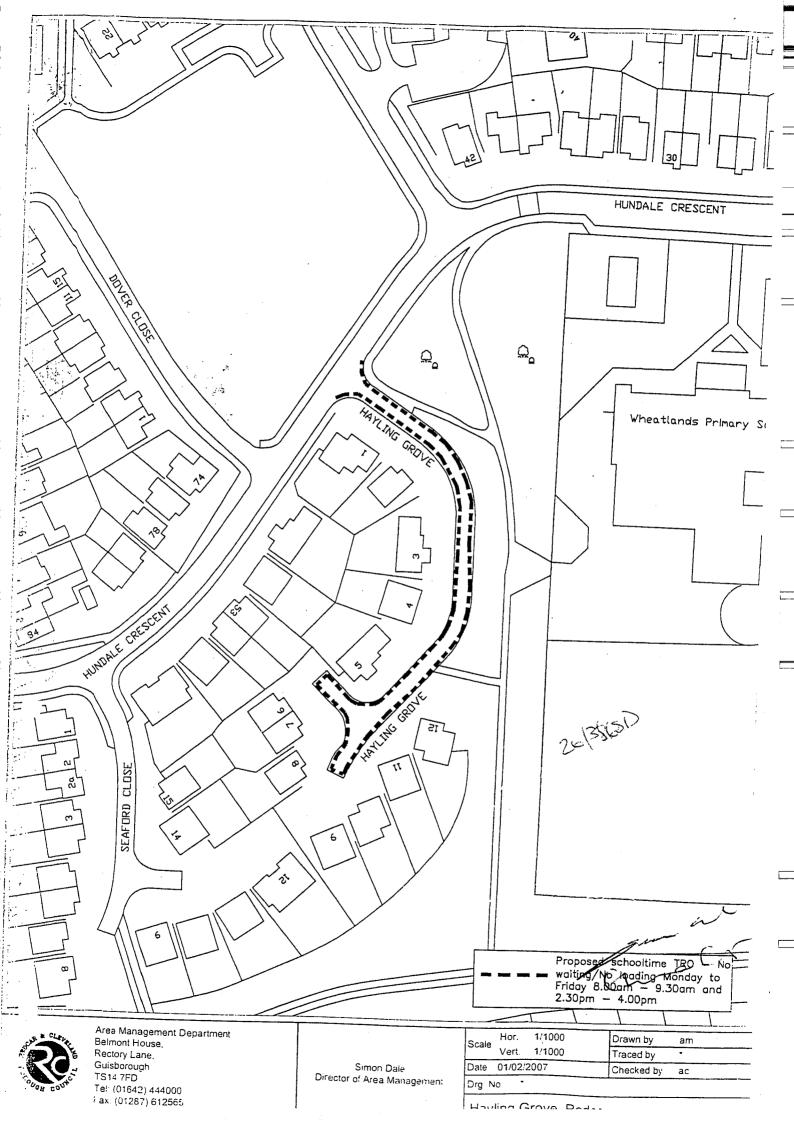
Station Road

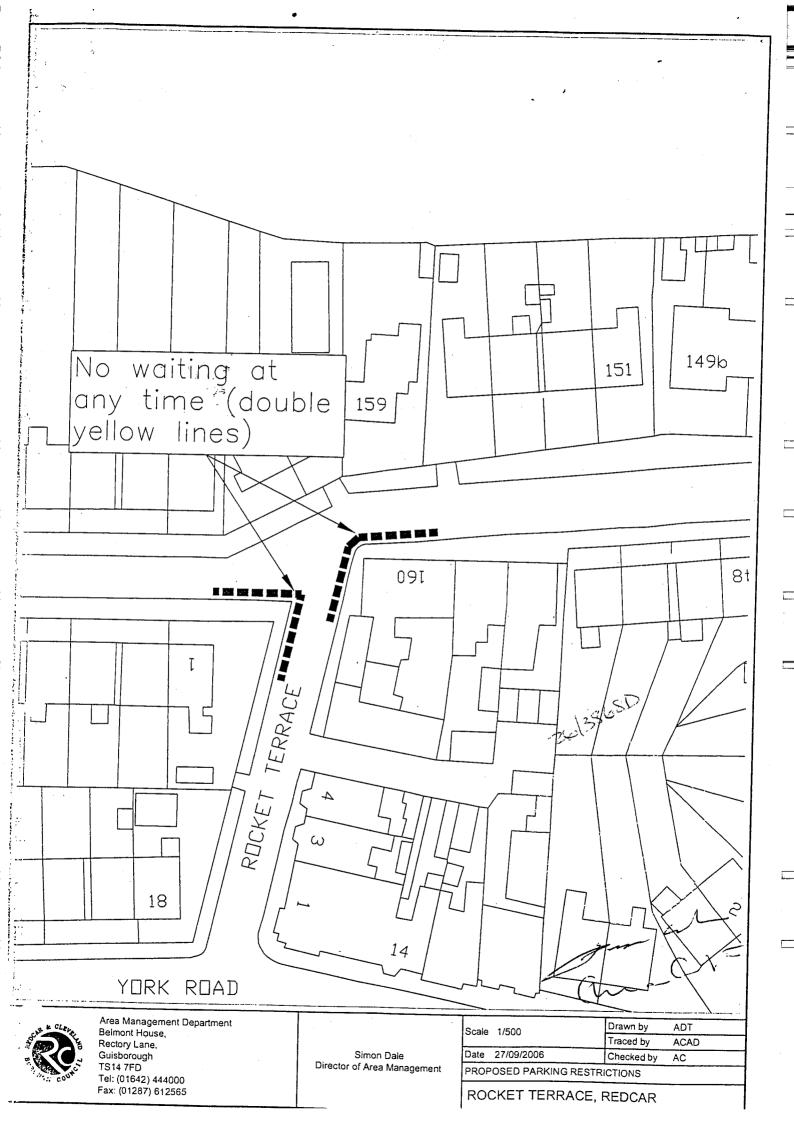
West side from a point 10 metres south of its junction with Newcomen Terrace for a distance of 18 metres.

- m. By inserting Schedule No. 12.00 Unlimited Waiting Bay.
- n. By inserting the following into Schedule No. 12.00 Unlimited Waiting Bay.















REDCAR AND CLEVELAND BOROUGH COUNCIL (REDCAR) (WAITING AND LOADING AND PARKING PLACES) (CONSOLIDATION) (AMENDMENT) ORDER (NO. 1) 2007

The Council of the Borough of Redcar and Cleveland (hereinafter referred to as "the Council") under Sections 1, 2, 4, 32, 35, 45, 46, 47, 53 and Part IV of Schedule 9 of the Road Traffic Regulation Act 1984 (hereinafter referred to as the "Act of 1984") and of all other enabling powers and after consultation with the Chief Officer of Police in accordance with part III of Schedule 9 of the Act of 1984 hereby makes the following Order:-

- 1. This Order shall come into operation on the 25th day of June 2007 and may be cited as the Redcar and Cleveland (Consolidation) (Amendment) (Order No. 1) 2007.
- 2. The Redcar and Cleveland Borough Council (Redcar) (Waiting and Loading and Parking Places) (Consolidation) Order 2003 ("the Order") is hereby amended as follows:
 - a) Delete from Schedule No. 1.00 No Waiting at Any Time

Peirson Street

The south side from its junction with Clifford Street for a distance of 16 metres in an easterly direction.

b) Insert to Schedule No. 1.00 – No Waiting at Any Time

Corporation Road

The north side from its junction with Sandringham Road for a distance of 10 metres in a westerly direction.

South side from a point 115 metres west of its junction with West Dyke Road, for a distance of 167 metres in a westerly direction.

Peirson Street

The south side from its junction with Elliot Street for a distance of 24 metres in an easterly direction.

Sandringham Road

The west side from its junction with Corporation Road for a distance of 16 metres in a northerly direction.

Warwick Road

North-side, from its-junction with Bamburgh-Close, for a distance of 33 metres in an easterly direction.

- c. Insert Schedule No. 2.12 No Waiting Monday to Friday 8:30 9:30 a.m. and 2:45 p.m. 3:45 p.m.
- d. Insert the following to Schedule No. 2.12 No Waiting Monday to Friday 8:30 a.m. 9:30 a.m. and 2:45 p.m. 3:45 p.m.

Keswick Road

The east side from a point 10 metres south of its junction with Ambleside Avenue to a point 13 metres north of its junction with Penrith Close

The west side from a point 10 metres north of its junction with Penrith Close to a point 10 metres south of its junction with Ambleside Avenue.

Mersey Road

East side from a point 60 metres south of its junction with Corporation Road, for a distance of 284 metres in a southerly direction.

West side from a point 60 metres south of its junction with Corporation Road to its junction with St Joseph's Court.

West side from its junction with St Joseph's Court to its junction with Thames Road.

St Joseph's Court

Both sides from its junction with Mersey Road for its full length.

Thames Road

North side from its junction with Mersey Road, for a distance of 10 metres in a westerly direction.

- e. Insert Schedule No. 2.30 No Waiting Monday to Friday 8:00 a.m. 9:30 a.m. and 2:30 p.m. 4:00 p.m.
- f. Insert the following to Schedule No. 2.30 No Waiting Monday to Friday 8:00 a.m. 9:30 a.m. and 2:30 p.m. 4:00 p.m.

Hayling Grove

Both sides from its junction with Hunsdale Crescent its full length.

g. Delete the following from Schedule No. 2.9 – No Waiting Saturday and Sunday 9:00 a.m. – 3:00 p.m.

West Dyke Road

East side from a point 100 metres south of its junction with Thrush Road for a distance of 42 metres in a southerly direction.

Coniston Avenue

East side from its junction with Lakes Avenue for a distance of 38 metres in a southerly direction.

Rydal Avenue

East side from its junction with Lakes Avenue for a distance of 27 metres in a northerly direction.

Brooksbank Avenue

Both sides from its junction with West Dyke Road for a distance of 10 metres in a westerly direction.

Westfield Avenue

South side from its junction with West Dyke Road for a distance of 15.5 metres in a westerly direction.

h. By inserting the following to Schedule No. 3.11 – No Loading and Unloading Monday to Friday 8:30 a.m. – 9:30 a.m. and 2:45 p.m. – 3:45 p.m.

Keswick Road

The east side from a point 10 metres south of its junction with Ambleside Avenue to a point 13 metres north of its junction with Penrith Close.

The west side from a point 10 metres north of its junction with Penrith Close to a point 10 metres south of its junction with Ambleside Avenue.

Mersey Road

East side from a point 60 metres south of its junction with Corporation Road for a distance of 284 metres in a southerly direction.

West side from a point 60 metres south of its junction with Corporation Road to its junction with St Joseph's Court.

West side from its junction with St Joseph's Court to its junction with Thames Road.

St Joseph's Court

Both sides from its junction with Mersey Road for its full length.

Thames Road

North-side from its junction-with-Mersey-Road for a distance of 10 metres in a westerly direction.

i. By deleting from Schedule 3.80 – No Loading and Unloading Saturday and Sunday 9:00 a.m. – 3:00 p.m.

South side from its junction with West Dyke Road to its junction with Coniston Avenue.

Coniston Avenue

East side from its junction with Lakes Avenue for a distance of 38 metres in a southerly direction.

Rydal Avenue

East side from its junction with Lakes Avenue for a distance of 27 metres in a northerly direction.

Brooksbank Avenue

Both sides from its junction with West Dyke Road for a distance of 10 metres in a westerly direction.

Orchard Road

North side from its junction with West Dyke Road for a distance of 15 metres in a westerly direction.

Westfield Avenue

South side from its junction with West Dyke Road for a distance of 15.5 metres in a westerly direction.

j. By deleting the following from Schedule No. 7.20 – Limited Waiting 8:00 a.m. – 6:00 p.m. 1 Hour, no return within 2 Hours.

Scott Street

East side from a point 8 metres north of its junction with Thrush Road for a distance of 9 metres in a northerly direction.

k. By inserting the following into Schedule No. 7.20 – Limited Waiting 8:00 a.m. – 6:00 p.m. 1 Hour, no return within 2 Hours.

Scott Street

East side from a point 8 metres north of its junction with Thrush Road for a distance of 7 metres in a northerly direction.

I. By deleting the following from Schedule 7.50 – Limited Waiting Monday to Saturday 8:00 a.m. – 6:00 p.m. 2 Hours no return within 2 Hours.

Station Road

West side from a point 10 metres south of its junction with Newcomen Terrace for a distance of 18 metres.

- m. By inserting Schedule No. 12.00 Unlimited Waiting Bay.
- n. By inserting the following into Schedule No. 12.00 Unlimited Waiting Bay.

